Cappella: Establishing Multi-User Augmented Reality Sessions Using Inertial Estimates and Peer-to-Peer Ranging

John Miller Carnegie Mellon University jmiller4@andrew.cmu.edu

Elahe Soltanaghai University of Illinois at Urbana-Champaign elahe@illinois.edu

Raewyn Duvall Carnegie Mellon University rduvall@andrew.cmu.edu

Jeff Chen

Carnegie Mellon University kochengc@andrew.cmu.edu Vikram Bhat

Carnegie Mellon University vgbhat@andrew.cmu.edu

Nuno Pereira

Carnegie Mellon University npereira@andrew.cmu.edu

Anthony Rowe

Carnegie Mellon University agr@ece.cmu.edu

ABSTRACT

Current collaborative augmented reality (AR) systems establish a common localization coordinate frame among users by exchanging and comparing maps comprised of feature points. However, relative positioning through map sharing struggles in dynamic or featuresparse environments. It also requires that users exchange identical regions of the map, which may not be possible if they are separated by walls or facing different directions. In this paper, we present Cappella¹, an infrastructure-free 6-degrees-of-freedom (6DOF) positioning system for multi-user AR applications that uses motion estimates and range measurements between users to establish an accurate relative coordinate system. Cappella uses visual-inertial odometry (VIO) in conjunction with ultra-wideband (UWB) ranging radios to estimate the relative position of each device in an ad hoc manner. The system leverages a collaborative particle filtering formulation that operates on sporadic messages exchanged between nearby users. Unlike visual landmark sharing approaches, this allows for collaborative AR sessions even if users do not share the same field of view, or if the environment is too dynamic for feature matching to be reliable. We show that not only is it possible to perform collaborative positioning without infrastructure or global coordinates, but that our approach provides nearly the same level of accuracy as fixed infrastructure approaches for AR teaming applications. Cappella consists of an open source UWB firmware and reference mobile phone application that can display the location of team members in real time using mobile AR. We evaluate Cappella across multiple buildings under a wide variety of conditions, including a contiguous 30,000 square foot region spanning multiple floors, and find that it achieves median geometric error in 3D of less than 1 meter.

INTRODUCTION

Driven by advances in visual-inertial odometry (VIO), simultaneous localization and mapping (SLAM), and miniaturized depth sensing technologies, we are seeing augmented reality (AR) become more accessible on a wide variety of platforms. Mobile phones are now equipped with dedicated hardware to enable richer AR experiences, including multiple cameras, specialized processors, ultra-wideband (UWB) ranging radios [3], and small LiDAR depth sensors. Navigation applications like Google Maps, utilities like IKEA Place, and games like Pokemon Go have shown some of the early potential

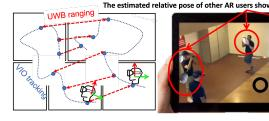


Figure 1: Cappella offers a distributed infrastructure-free relative positioning framework that allows multiple mobile users to create a collaborative AR session even in non-line

of AR on mobile phones. These applications are typically built on top of existing AR frameworks like ARKit, ARCore, MixedReality Toolkit, and Vuforia.

Primarily driven by table-top gaming, we are now seeing applications where multiple users interact with shared content [2]. This is relatively straightforward in controlled environments, where all users can exchange a common set of reliable visual features. However, one could imagine extending these applications to larger and more complex domains, where simple feature sharing is infeasible. Take, for example, a first responder or firefighter application, where teams of users navigate through a previously unexplored or harsh (damaged/modified) environment while wearing an AR headset. With a robust multi-user AR platform, first responders could see the status and position of fellow teammates and the location of support vehicles even through walls without any a priori scene information. We already see this is a challenge in systems like the Army Integrated Visual Augmentation System (IVAS) [49] which is using modified Hololens 2 headsets for indoor/outdoor team awareness. In the mobile phone context, this same type of platform could help find a friend at a concert venue that is both large and with highly dynamic lighting and dynamic staging.

Localization of users and other objects in the environment within a common coordinate system is a critical requirement for wide-area multi-user AR applications. In order to overlay virtual content from the user's perspective that is "anchored" to the physical world, it is necessary to track the pose of the user's display relative to the world. As the user moves and rotates the display, the projected content needs to move accordingly, which requires accurate 6DOF motion tracking. With a single user, it is sufficient to perform this tracking with respect to any arbitrary starting pose. However, the

¹Like its musical inspiration, Cappella utilizes collaboration among agents to forgo the need for instrumentation

problem becomes more challenging with multiple users since each tracking instance must share the same 6DOF origin. This problem can be slightly simplified to 4DOF when the gravity direction for all devices is assumed to be known using inertial (IMU) sensors.

Current AR frameworks like Apple's ARKit and Google's ARCore provide multi-user support by sharing visual (and depth) features between users to establish their coordinate system. As each user detects distinguishable features in the environment, these features are collected into a map using SLAM. By sharing this map, other users can localize themselves if they detect the same visual features. However, obtaining a successful feature match requires the users to view the surrounding scene from a very similar perspective [2]. In addition, feature matching struggles if objects have been moved, become occluded, or if lighting conditions have changed. In many practical applications, users are often taking disjoint paths through the environment, so there will likely be no common visual features for map matching, either because the users are separated by walls, are facing different directions, or because the environment is too visually uniform. Additionally, in order to provide building-scale coverage and beyond, it is necessary to maintain a large and dense feature map, which quickly becomes impractical to store and share.

This paper addresses these challenges by proposing Cappella, a distributed relative positioning framework that allows multiple users to create an on-demand collaborative AR session. Cappella uses peer-to-peer distance measurements to establish a common coordinate frame, so it does not rely on any positioning infrastructure or sharing of map data. In our implementation, range measurements come from UWB radios, which are now available on the latest generation of mobile phones and specialized AR headsets [3]. To our knowledge, Cappella is the first multi-user AR system to use peer-to-peer ranging to establish a coordinate frame rather than external infrastructure or feature maps. Cappella's key innovation is the design of a collaborative particle filter that jointly estimates the poses of all AR users relative to each other. Since it does not rely on sharing visual features, this approach is broadly applicable to static or dynamic environments, both indoor and outdoor, including scenarios where the need for visual pre-mapping is a nonstarter.

To achieve this, Cappella captures the local inertial information from each individual AR user, providing a 6DOF odometry estimate of this user over time. While tracking motion, Cappella collects distance ranges (using UWB) to other users and combines these information sources using a particle filter. Like most inertial tracking systems, VIO tracking estimates are smooth and locally accurate but drift over time and are only relative to the start pose. UWB ranges, on the other hand, provide absolute distance information and do not drift over time, but they are infrequent and noisy. By combining these complementary sensors, we achieve the best of both worlds. The absolute nature of UWB ranges allows us to correct VIO drift over time, while noise in UWB readings is smoothed by the VIO. In addition, the distributed architecture of Cappella allows each user to locally estimate the pose of other AR users with minimal message exchange between users.

One core challenge in implementing the joint particle filter is the state-space explosion as the number of AR users grows, a common dilemma faced by the robotics community in systems which track a large number of state variables. A common robotics solution is to use Rao-Blackwell factorization (RBPF) to reduce the required number of particles to a tractable level [59]. Whereas many RBPF implementations, such as the popular LiDAR SLAM package GMapping [25], perform factorization over a grid or landmark map, Cappella performs factorization over other users' locations. This has a "collaborative" effect, wherein ranges to one user can improve the location estimates of the other users. Compared to a more traditional particle filter where each user is tracked independently, we show that the collaborative approach is able to improve accuracy while maintaining a reasonable memory footprint that grows linearly with the number of tracked nodes. In addition, our filter formulation allows for sporadic UWB and VIO updates, loosening communication constraints in the system design over methods that rely on fixed-rate updates.

In order to prototype Cappella in a teaming use-case, we developed a mobile AR application for iOS. Our technique is applicable to any relative tracking system that uses inertial data and ranging estimates and hence could also be applied to AR headsets in handsfree applications like aiding first responders. Since UWB APIs are not available to mobile phone developers at the time of this writing, we created peer-to-peer ranging firmware for the MDEK1001 evaluation module from Decawave. The firmware allows a phone to pair with the MDEK module over BLE, which discovers and ranges with any number of nearby UWB devices. The firmware is also able to multiplex a BLE connection with the phone while simultaneously performing low-power neighborhood discovery using a scalable rate-adaptive round-robin protocol for ranging.

We evaluated the performance of our system in many environments across four different buildings, including long corridors, different sizes of rooms separated by concrete, drywall, and various other construction materials. We tested in static as well as dynamic environments with moving people, furniture, and changing lighting. One of our tests includes five users moving around a large contiguous 3-floors area (30,000+ sq ft) within an office building. We moved furniture and toggled lighting in several tests to simulate more dynamic elements often found in the wild. In each test, the users walked freely, creating many non-line-of-sight (NLOS) scenarios with multiple walls between users. Across all of these experiments, Cappella provides a mean 3D geometric error performance of 0.9 m between users given different random walking paths. In addition, we observe that the quality of AR performance is sensitive to more than just geometric positioning error. Camera lens parameters, bearing, and distance combine to define visual registration errors that are highly dependant on the scene geometry. To better capture these effects, we also evaluate our system in terms of pixel error, which more accurately captures the visual displacement errors experienced by users. We observe that Cappella provides significantly lower pixel error compared to baseline methods. Our application source and UWB firmware are all open-source and available on GitHub.

Our core technical contributions are:

- An infrastructure-free multi-user AR system with real-time 6DOF positioning of users relative to each other.
- A distributed Rao-Blackwellized Particle Filter (RBPF) formulation and implementation that uses VIO and UWB readings complementarily to jointly estimate the user positions.

- An energy-efficient peer-to-peer UWB protocol with opensource firmware tailored toward wide-area relative positioning.
- An open-source end-to-end implementation and thorough evaluation of the proposed system. Our code is available on GitHub (https://github.com/WiseLabCMU/slam3d)

2 RELATED WORK

The topic of indoor positioning has received much attention over the past several decades for applications ranging from first responder tracking to autonomous drone navigation. In the context of multi-user AR, a key requirement is to be able to track several individuals relative to one another. There have been a plethora of approaches that satisfy this requirement, and we observe that they can be broadly classified based on how they establish a common coordinate frame between individuals: (1) static infrastructure systems, which use pre-placed, explicit infrastructure as a common reference, (2) dynamic mapping systems, which create maps of implicit infrastructure through environmental sensing and share these maps to provide a common reference, or (3) infrastructure-free systems, which forgo infrastructure entirely and instead use direct peer-to-peer measurements.

Systems based on static infrastructure have the fundamental limitation that they need to be installed *a priori*, so their use in AR is limited to environments that have been selectively prepared. Dynamic mapping systems relax this requirement by generating maps of the environment to use as impromptu infrastructure, but can be unreliable in dynamic environments where changes in lighting conditions or displacement of objects can make maps outdated or ambiguous. Infrastructure-free systems like Cappella enable AR applications in more general environments where mapping may be infeasible or ineffective.

2.1 Static Infrastructure Systems

There are many types of localization systems that rely on static infrastructure to establish a common coordinate frame. Outside-in tracking systems like OptiTrack use motion tracking cameras or other forms of active sensing in the environment to estimate the locations of several users. These systems are often expensive and are restricted to a small area of operation where the infrastructure is installed. Alternatively, visual fiducial markers, such as ARTags [30, 39] and AprilTags [29, 62, 67], are frequently used in AR systems to provide a reference between the physical environment and virtual objects. While these passive markers can be accurately localized with only a camera and low computational requirements, they only provide a location estimate when the tag is within the field of view of the camera, which means a dense deployment is required for wide-area coverage.

Beacon-based solutions provide continuous localization using UWB [44, 47, 57], BLE [15, 56], or ultrasound [24, 31, 33] ranging. These technologies are frequently combined with some form of odometry, either from an IMU or VIO, to smooth the location output and reduce the density of beacons required [18, 23, 35, 47, 52, 58, 61]. Cappella takes an approach similar to these systems, but rather than relying on fixed beacons in the environment, it instead uses peer-to-peer UWB ranges between users. This eliminates the need

for any infrastructure, which enables AR applications to be untethered from specific physical spaces. Other works that take this approach of peer-to-peer ranging will be explored in Section 2.3.

2.2 Dynamic Mapping Systems

Simultaneous localization and mapping (SLAM) is a class of vision-based localization techniques for identifying and then leveraging features in an environment to track the position of a moving device. These methods use either monocular cameras [1, 5, 20, 40], depth cameras [4, 36, 66], or stereo cameras [9, 11, 65] to detect visual features from the scene, extract the 3D coordinates of the features, and determine the device's 6DOF pose. These coordinates, however, are only relative to an arbitrary origin point that is not common across devices or across tracking sessions on the same device.

Collaborative AR and VR systems have been discussed in the academic literature as early as the late 90's [8, 37, 46, 54], where specialized localization systems were used to combine coordinate frames. More recent developments in AR frameworks, such as Google's ARCore, Cloud Anchors, Apple's ARKit, and Microsoft's Spatial Anchors have enabled multi-user capabilities. In these systems, each AR device individually performs SLAM to capture the visual features of the physical space relative to its local coordinate system. The users then share these visual maps to establish a common coordinate system and estimate the pose of other users. To share these maps between the users, Google ARCore uses a cloud-based architecture, which combines these maps centrally and sends the updated maps to all the users. Apple ARKit uses a peer-to-peer architecture, where the host of the AR session shares its current map with the users joining the session. However, any of these techniques impose significant communication overhead [53]. These maps consist of dense visual features, 3D meshes, or raw point clouds, which are usually large and difficult to transfer. In addition, the map matching algorithms assume a significant overlap between all of the users, which becomes unwieldy in terms of network traffic and computation in large areas. In many realistic scenarios, users often take disjoint paths through the environment, thus making map matching much more challenging and substantially increasing the convergence time.

2.3 Infrastructure-Free Systems

Traditional localization systems typically have the goal of estimating the "absolute" location in a fixed coordinate system that is mapped to the physical space using external systems. In this sense, the idea of "localization" is inherently tied to the existence of some form of infrastructure from which to base the measurements. However, reliance on infrastructure is infeasible in many AR scenarios, especially in the presence of multiple users. Instead, Cappella determines the relative positions between users to establish a common coordinate system for multi-user AR applications. For example, to display a virtual overlay of an object on the screen, it uses the knowledge of the object's position relative to the user itself instead of anchoring it to the physical space.

The concept of relative localization has been used in sensor network localization for collectively locating stationary [41, 55] and mobile [21, 38, 51] nodes with respect to each other. These works provide the theoretical foundation for network localization using

graph theory [7, 13, 21, 22, 28, 48] or Bayesian inference methods [14, 45]. However, most of these systems are only evaluated in simulation and either do not run in real time, are limited to 2D tracking, or do not provide enough accuracy for AR applications.

Infrastructure-free localization has also been explored in robotics for localizing teams of drones or ground robots with respect to each other [14, 16, 35, 47], either by utilizing visual object detection [43, 60, 68] or fusing odometry with distance measurements [6, 12, 26, 27, 34, 34, 35, 64]. These solutions primarily use either windowed graph-based optimization or online filtering to perform sensor fusion.

With Cappella, we also seek to fuse visual odometry with peerto-peer UWB ranges. In fact, the problem formulation for multi-user AR is the same as that used in the robotics community for multirobot localization. However, most of the above approaches are limited in their applicability to wide-area (building-scale) tracking. The evaluations are limited to small scenarios with short trajectories where devices remain in line of sight (LOS) most of the time. [63] and [64] have a similar problem formulation to Cappella, where tightly-coupled visual-inertial fusion is performed first, and then UWB ranges are incorporated in a second-level optimization step, but use windowed optimization and only evaluate their approach for short LOS traces. [34] and [12] use particle filtering like Cappella, but only work in 2D.

In this paper, we present a distributed relative positioning framework based on a collaborative particle filtering approach that enables wide-area relative 6DOF pose estimates of AR users without requiring any pre-existing infrastructure, prior mapping, known initial position, or line-of-sight operation.

3 SYSTEM OVERVIEW

This section provides an overview of the high-level system blocks and filtering algorithm needed to perform relative localization and display AR content on the screen.

3.1 Problem Formulation

We consider an indoor scenario consisting of *N* mobile users (nodes), all with unknown positions and orientations. The positions are unknown in 3D, but we assume that all nodes are able to measure the direction of gravity using their on-board accelerometers, which provides a common reference for two of the three orientation dimensions. Therefore, each node has four remaining degrees of uncertainty (three positional and one rotation about the gravity axis).

Each mobile user has an AR *display device* and wants to position all other users, defined as *target devices*, with respect to itself, without requiring any *a priori* knowledge of the physical space or pre-installed infrastructure. The positioning framework has to work in real-time on limited compute platforms and needs to scale feasibly with the number of devices being tracked. All AR devices are equipped with two sensor systems:

VIO tracking: Many devices that support AR, including smart
phones and most AR headsets, provide developer access to their
internal VIO tracking. VIO tracks the motion of the camera by
fusing detected visual feature points with inertial sensor data, including accelerometers and gyroscopes. The output of VIO is the
position and orientation of the device with respect to the reference frame defined at startup, with the +y axis pointing towards

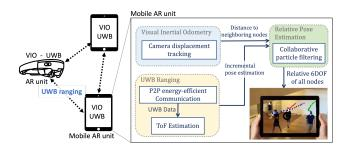


Figure 2: System Overview. A mobile user's device locates several other target devices using a combination of VIO tracking and UWB ranging. 6DOF relative tracking enables AR overlays to be drawn on the display.

the direction of gravity, which VIO is able to estimate using the accelerometer. Even though VIO provides the camera displacement over time, there is no common origin between multiple users to extract their relative positions, apart from a common gravity axis. Another challenge of VIO data is the accumulated drift error over time and sensitivity to environment conditions, such as lighting and motion. [50] contains a popular open-source VIO implementation; Cappella uses whatever source of VIO the AR platform provides.

- UWB ranging: Among various wireless ranging technologies that can penetrate obstacles (e.g. Bluetooth, UWB, WiFi, ultrasound), UWB is the most promising technology to combat multipath propagation in cluttered environments [52]. As a result, we are seeing the appearance of UWB chips on the latest mobile phones, providing peer-to-peer ranging [3]. However, each UWB-equipped device is only capable of measuring its distance to neighboring devices that are in range (< 10 20m). Given the mobility of users, we cannot assume that range measurements occur synchronously or with any sort of regularity, resulting in sparse measurements that are difficult to use for real-time positioning. Additionally, UWB will occasionally provide erroneous measurements due to multipath in NLOS conditions.
- Data Communication: We assume that each user's device can
 communicate its state information to any neighbors in a peerto-peer manner. This requires relatively low data rate exchanges
 and could either leverage the UWB transmissions directly or use
 an ad hoc method like WiFi Direct or Bluetooth. One of the key
 benefits of our collaborative filtering approach is that devices
 only need to exchange data with their neighbors that are replying
 to UWB messages (not a fully connected network).

3.2 System Architecture

Cappella adopts a scalable *distributed architecture* in that each device computes the relative pose of its neighbors using peer-to-peer distance measurements. To deal with the sparsity of UWB readings, range measurements are combined with local camera VIO traces. The absolute nature of UWB ranging allows it to correct VIO drift over time. Finally, Cappella leverages the presence of multiple users and their mobility to collaboratively estimate the relative position of all users, improving the overall positioning accuracy

while maintaining low computational overhead. An overview of Cappella framework is depicted in Figure 2. Upon startup of an AR app, the AR session tracks the pose of the device using VIO from the AR API and begins collecting UWB ranges from neighboring devices. These measurements are then passed to a particle filter to estimate each device's relative location. The following sections elaborate on Cappella's collaborative pose estimation technique and the underlying challenges.

4 RELATIVE POSE ESTIMATION

Here we describe our relative positioning framework, which uses a particle filter for tracking the N-1 target devices relative to the display device. We start by explaining a simple approach that tracks each target device independently and then demonstrate how it can be enhanced by tracking all devices jointly, using Rao-Blackwellized particle filtering (RBPF) to ensure that the problem remains tractable as N grows.

4.1 AR Projection with Relative Coordinates

To project another user's location onto the AR display, a reference coordinate system is required. Since Cappella aims to do so in an infrastructure-free fashion, we formulate the target device rendering relative to the current pose of the AR display rather than using absolute coordinates. The pixel coordinates of the virtual object on the display are defined as $[u,v]^T$:

$$[u',v',w']^T = K * D_O^{-1} * V_O$$
 (1)

$$[u,v]^T = [u',v']^T/w'$$
 (2)

where D_O is a 4x4 matrix encoding the 6DOF pose of the display relative to some arbitrary origin, V_O is a 4x1 vector encoding the 3DOF position of the target device relative to that same origin, and K is a 3x4 matrix encoding the intrinsic properties of the virtual camera such as resolution, and focal length [32]. We can simply combine the first two matrices as:

$$V_D = D_O^{-1} * V_O, (3)$$

where V_D is now the 4x1 vector representing the position of the target object *relative* to the display. As such, there is no requirement to explicitly track a global origin as long as all of the virtual content is converted to the display device's local coordinate system before rendering. This can be achieved by simply tracking each user's position and orientation relative to the display device and transforming that user's local AR content accordingly.

4.2 Particle Filter (PF) Formulation

A particle filter for our state estimation has the following benefits: (i) it is computationally easy to run online, (ii) it allows us to use arbitrary noise models to describe VIO and UWB errors, (iii) it can maintain multiple hypotheses when the solution space is underdetermined, and (iv) it is agnostic to update rate, so range measurements can be performed asynchronously while targets are moving. It is notable that this approach allows a location estimate to be available at the same rate as VIO updates, not just when range measurements are performed. This means that AR content can move accurately at a high framerate even when UWB ranges are slow or temporarily unavailable.

4.2.1 State Space. We wish to track each device $V_D^{(i)}$ relative to the display D. Each V_D consists of three positional components, x, y, and z. In addition, since the VIO estimates from each device are with respect to a separate origin with a separate orientation, we need to add components to the state space to track the orientation of each device as well. By default, each VIO origin will have its +y axis aligned with the gravity vector (up). Therefore, Cappella only needs to estimate a single orientation angle θ around the vertical (+y) axis for each V_D .

Internally, VIO tracks the vertical direction using the device's accelerometer. While accelerometer bias, scale, and off-axis error can cause slight pitch and roll deviation between devices, we found this to not be a significant error in practice worth modeling in the estimator. The yaw angle, however, is completely indeterminate between devices with different starting orientations 2 . Thus, our state-space for each tracked device has 4 dimensions: $x^{(i)}$, $y^{(i)}$, $z^{(i)}$, and $\theta^{(i)}$.

The particle filter works by sampling from this state space and tracking the weighted samples as measurements become available. Roughly speaking, VIO measurements for device i update the positions of the samples in $[x^{(i)}, y^{(i)}, z^{(i)}, \theta^{(i)}]$ -space and UWB measurements between the display device and device i update the relative weights of the particles according to their agreement with the measured distance. These measurement functions are described in more detail in the following sections.

4.2.2 VIO Measurements. VIO, like other forms of odometry, tracks a device's motion over time relative to some arbitrary origin. It measures dx, dy, and dz. Although AR frameworks on mobile devices normally perform loop closure to help mitigate drift, there is still a steady accumulation of integration error that occurs in practice, both in position and orientation about the vertical axis. Based on empirical data collected from Apple ARKit and also the results shown in [52], we model these errors as Gaussian with small standard deviations σ_{xyz} and σ_{θ} , respectively. This small amount of noise accounts for minor errors in feature matching, scale estimation, and IMU biases that are present in VIO measurements but are not modeled in the particle filter. The state update equations for VIO at time t are:

$$x^{(i)}(t+1) = x^{(i)}(t) + dx * \cos\theta^{(i)} + dz * \sin\theta^{(i)} + N(0, \sigma_{xyz}^2)$$
 (4)

$$y^{(i)}(t+1) = y^{(i)}(t) + dy + N(0, \sigma_{xyz}^2)$$
 (5)

$$z^{(i)}(t+1) = z^{(i)}(t) + dz * \cos\theta^{(i)} - dx * \sin\theta^{(i)} + N(0, \sigma_{xyz}^2)$$
 (6)

$$\theta^{(i)}(t+1) = \theta^{(i)}(t) + N(0, \sigma_{\theta}^2) \tag{7}$$

We note that, although the linear velocity error σ_{xyz} and rotational velocity error σ_{θ} are modeled as Gaussian in our formulation, there may be some unexpected errors in VIO (such as large jumps) that would fall in the tail of the distribution. We correct such errors using resampling techniques that account for the possibility of these jumps (see "kidnapped robot problem" in [59]).

4.2.3 UWB Measurements. UWB measurements occur frequently but sporadically between pairs of nodes. They give a measurement of the distance between a pair of nodes, with an error that is roughly Gaussian with standard deviation σ_r [52]. However, consecutive UWB measurements between the same pair of devices are not

²While compass measurements can sometimes be used as an absolute yaw reference, they tend to be unreliable indoors [52].

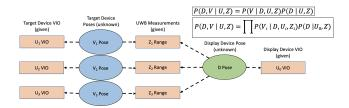


Figure 3: Cappella's particle filter formulation jointly estimates multiple user positions $(D \text{ and } V_i)$ by combining UWB (Z_i) and VIO (U_i) measurements. The measurement dependency graph illustrates that each V_i is conditionally independent given D, since each UWB measurement Z_i depends only on the pose of V_i and D (no UWB measurements are taken between V_i and V_j for $i \neq j$). Using Bayes' rule, the joint distribution can be factorized as shown, resulting in the Rao-Blackwellized formulation in the box.

perfectly independent, which breaks an assumption for Bayesian estimation techniques. This is due to systematic errors like antenna delay, clock frequency offsets between devices, and environmental conditions such as material penetration and multipath. Thus, using a Gaussian error model for these measurements in the particle filter can lead to false convergence and particle impoverishment, which are common issues for this type of estimator.

To combat these issues, we instead use a uniform probability model for UWB measurements. This way, several consecutive UWB measurements will not cause the particle weights to diminish as long as they fall within the bounds of the uniform model. The distribution extends $\pm 3\sigma_r$ from the measured range, and we assume there is a P_{nlos} chance that the UWB range is entirely wrong due to NLOS errors. The probability model for obtaining a UWB range Z_i between the display device D and the target device $V_D^{(i)}$ is thus:

$$P(Z_{ij}) = \begin{cases} P_{nlos} & \text{if } ||V_D^{(i)} - D|| - Z_i| > 3\sigma_r \\ 1 - P_{nlos} & \text{otherwise} \end{cases}$$
(8)

By modeling the UWB error as uniform and applying a universal P_{nlos} floor to the probability function, we can take advantage of the accuracy of the range measurements while still accounting for the possibility of NLOS ranges occurring. We demonstrate this in Section 6, where we evaluate the performance of Cappella across a wide array of environments in both LOS and NLOS conditions.

4.3 Collaborative Estimation with RBPF

A naive approach for tracking relative position of nodes is to define a completely independent particle filter for each AR node. As a result, the computational load scales linearly with the number of devices N. However, since the particle filters are run independently, the model does not leverage the synergistic information that could otherwise be used in a collaborative formulation to mitigate the accumulated error due to noise in the display device's own VIO tracking.

Alternatively, it would be possible to *jointly* model the states of all N moving devices. This way, every range could be used to improve the state estimation of all nodes in the joint distribution. However, sampling from 4N dimensional state-space would require

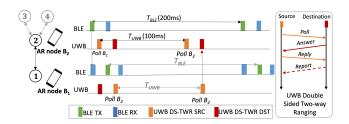


Figure 4: Cappella's BLE neighbor discovery and UWB ranging protocol allows energy-efficient peer-to-peer measurements while minimizing networking collision.

a number of samples exponential in N in order to adequately sample the growing dimensionality, which would mean computation and memory requirements that scale exponentially with the number of users. A solution to this problem arises when some state variables $Y^{(i)}$ are always conditionally independent given some other state variable X. When this is the case, it is possible to factorize the joint probability distribution and independently track each $Y^{(i)}|X$. This approach, called Rao-Blackwellization (RBPF), is common in the SLAM literature [59] as a means of estimating a map whose elements are conditionally independent given a user's location. As illustrated in Figure 3, our formulation of the relative positioning problem fits this framework, since UWB provides measurements of target device locations that are conditionally independent given the location of the display device.

In the RBPF formulation, a particle filter is used to represent the belief of the display device D, where each target device $V_D^{(i)}$ can be represented by any probabilistic distribution. We chose to also represent the target device estimates using particle filters. Thus, the design of Cappella amounts to a "two-layer" particle filter. In the first layer, the state space of D is sampled to track the location of the display device. Then, for each of those samples, a second-layer filter is created to track each of the target devices given that sample. In each of these second-layer filters, the state space of $V_D^{(i)}$ is sampled. In this way, the conditional relationship shown in Figure 3 is realized. In Section 6.7, we demonstrate the benefit of the collaborative nature of our joint RBPF formulation over the more common naive independent particle filter approach.

5 SYSTEM IMPLEMENTATION

There are three main components to the implementation of our system: a UWB ranging platform, an AR application with real-time positioning of all AR devices, and a large-scale ground truth collection system. The UWB ranging platform allows collection of range data between users in a dynamically sized ad hoc network. The AR application overlays digital objects on the estimated relative locations in the field of view of the display, allowing users to know where their teammates are without having a direct visual. It also collects ground-truth pose data by decoding AprilTags, which are placed strategically around the building to determine error in our system during data collection.







(a) Mobile units with built-in VIO & UWB node

(b) Ground truth measurement and a static tag used for baseline comparison

(c) Snapshot of a data collection session with multiple users

Figure 5: System components, including UWB ranging nodes, ground-truth markers, and mobile tablet application

5.1 UWB Ranging Prototype

Though not the focus of this paper, we realize that many localization researchers have struggled to find a UWB solution that can easily operate in peer-to-peer mode at scale. Unfortunately, most of the freely available reference implementations are designed for fixed infrastructure scenarios that may support mobile devices, as opposed to fully peer-to-peer operation. We imagine that phones with UWB hardware could eventually implement this functionality on-board once APIs become available.

A fully peer-to-peer ranging platform requires ad hoc ranging and neighborhood discovery. We developed an open-source and easy-to-use UWB firmware that provides these functionalities for the MDEK1001 modules from Decawave: (1) Neighborhood discovery using BLE's GAP discovery protocol, (2) coordinated doublesided two-way ranging (DS-TWR) using UWB and (3) an interface to external systems using either USB serial or a standard BLE GATT server. We designed our protocol under the assumption that we have a highly dynamic mesh of nodes with hidden terminals and asymmetric links that change on the order of seconds. The MDEK1001 is an all-in-one battery- or USB-powered module with an enclosure that pairs a Nordic nRF52832 MCU with a DW1000 chip. The Nordic chip has a 64 MHz Arm Cortex-M4 processor with integrated BLE radio that can be programmed to act like a stand-alone node or pair with a mobile phone. Our firmware image exposes a standard serial interface (the AT command set) with the ability to store default parameters to flash memory, making it easy to configure addresses, sleep modes, neighborhood discovery polling rates, and UWB ranging options.

The neighborhood discovery protocol is BLE's standard device discovery protocol. We allow users to define a custom advertisement period T_{BLE} (default period of 200 ms) and a configurable signal strength (RSSI) threshold for determining the most recent and closest neighbors. To save power when nodes are idle, we dutycycle background scanning and disable the UWB radio. A node in the system can announce that it wants to participate in active ranging through its BLE advertisements. This in turn will wake-up nearby nodes and activate their UWB radios. Figure 4 shows an overview of the BLE and UWB transactions required to perform neighborhood discovery and ranging. Note that the BLE discovery modules uses three channels and not just a single channel. Once activated, each node initiates a DS-TWR request (detailed in the upper right of the figure and in this application note [17]) over UWB at a user-configurable timing interval T_{UWB} , with a default value of 100 ms. In each T_{UWB} period, the node performs a new DS-TWR request to the next node in its local neighbor list.

If DS-TWR messages are dropped, either due to collision or packet corruption, the next polling interval is randomly offset to avoid repeated collisions. We use an exponential random distribution across T_{UWB} similar in nature to slotted ALOHA [42]. As one would expect, as the number of neighbors increases, the polling rate of each individual neighbor decreases. We provide users with a lookup table for T_{UWB} values needed to support particular maximum node densities within a single collision domain. As shown in Figure 4, you can see that node B_1 transmits every T_{UWB} to node B_2 , since it has no other neighbors. Node B_2 cycles through 3 total neighbors in its neighborhood list (the neighbor graph shown on the left). After nodes stop transmitting active ranging advertisements for a defined timeout, they return to their lower powered duty-cycled listening state. As shown in the bottom line of Figure 4, we also support simultaneously pairing an actively scanning node with a mobile device using a standard BLE GATT server. It is also possible to connect the MDEK1001 to a host device over USB serial or through its built-in RPI header. The default parameters of our firmware support 16-bit addressing (over 30K nodes) with cluster densities of 10 nodes at approximately 1 Hz update rates for each neighbor. Our low power sleep energy is on the order of 10 mW (mostly consumed by background BLE scanning) with an average active ranging energy of 800 mW. In practice, we see BLE neighbor discovery on the order of a 1-2 s with a typical 10-20 s eviction timeout. All source and documentation are available on GitHub (https://github.com/WiseLabCMU/Beluga/).

5.2 Prototype AR Application

We developed a prototype of Cappella as a mobile AR application running on iOS. This application provides two main features: (1) it shows the relative location and orientation of other users in the scene in AR (shown in Figure 5-c), and (2) it coordinates groundtruth data collection among mobile users (shown in Figure 5-b). The mobile app collects VIO data using Apple's ARKit and UWB ranging data using a MDEK1001 module from Decawave over BLE. All ranging and communication information is shared using MQTT over WiFi, but this could conceptually be replaced by WiFi Direct or some similar peer-to-peer protocol. ARKit captures VIO data at 60 Hz and we collect UWB ranges with a polling rate of 10 Hz. As described earlier, the actual rate at which UWB data is received by each mobile user can vary and depends on the distance and number of neighbors around a particular node. Cappella is also resilient to message drops and reasonable levels of jitters (tens of ms). With message latency on the order of 100ms, it appears to perform well and is within common bounds for most single-hop wireless communication systems. It should be noted that in the current experimental platform, each node communicates using WiFi or LTE from the mobile device, but this could be easily replaced with WiFi direct or other peer-to-peer protocols in a production implementation.

5.3 Ground Truth Collection

One of the biggest challenges for assessing the performance of a 6DOF positioning system at scale is accurately collecting ground-truth poses. We developed a data collection framework that periodically guides users to converge on "check-in" locations where



Figure 6: Snapshots of tested environments with different lighting and multipath conditions, including one large contiguous multi-floor environment

AprilTags were used to accurately record 6DOF pose. We first installed over a dozen 8.5 by 11 in AprilTags [62] across the multiple floors of our test buildings with retro-reflective markers on each corner. We surveyed the corners of each AprilTag using a total station with an advertised accuracy on the order of millimeters. In smaller experiments, we placed a number of AprilTags in fixed relative locations. To coordinate synchronized ground-truth readings between different users, we integrated an AprilTag decoder into the AR application, in which the users are instructed to move to the nearest AprilTag and wait until all users across the building had a high-confidence ground-truth measurement. Given the known tag location and the pose estimated by the AprilTag decoder [62], the application computes the ground-truth location, which is then published over MQTT to a central logging service.

6 EVALUATION

In this section we discuss our experimental setup, evaluation metrics, and perform a sensitivity analysis of a number of factors, including changes in lighting, background motion, user walking patterns, and RF non-line-of-sight conditions.

6.1 Experimental Setup

Our primary evaluation of Cappella consisted of a deployment across a 30,000 sq ft area spanning 3 floors of an office building, with 3 to 5 users walking in an arbitrary fashion, and 9 static nodes

deployed for baseline comparison, as shown in Figure 6. We also stress tested Cappella in a diverse set of environments, both indoor and outdoor, different lighting conditions, as well as dynamic environments. The snapshots of these environments are shown in Figure 6. In all of these experiments, each user carried an iPad or iPhone with a built-in VIO tracking and a UWB node attached to the back of the device (as shown in Figure 5-a), while the static nodes consisted of just the UWB platform. As noted before, Cappella does not require any pre-installed infrastructure or static beacons for positioning, and here the static nodes are only used for our baseline comparison. Unless otherwise specified, all of our presented results only use ranges from mobile nodes.

The experiments consist of both LOS and heavy NLOS situations, with many instances where users are spread across 3 different floors with one or more dry/concrete walls between them. No instructions are provided to users on how to walk or how to hold the tablets. For 7 different experiments and 10-15 minute per run, the users walk with different speeds and periodically stand stationary, resulting in a total of about 40 minutes worth of data per person. This data is divided into an "evaluation" set, where users are walking normally, and a "sensitivity analysis" set, where users are walking in pre-defined patterns (evaluated in Section 7). As explained in Section 5.3, the ground truth was obtained with a number of April-Tags surveyed in a global coordinate frame using a total station. To synchronize the ground-truth measurements between users, the AR application guides users to scan a nearby AprilTag every 5-30 s over the course of each experiment.

6.2 Evaluation Metrics

It should be noted that the quality of AR performance is sensitive to more than just geometric error. Camera lens parameters, bearing, and distance combine to create the visual error seen by a user. To better capture these effects, we introduce an AR-specific metric, called display-proportional error (DPE), that combines distance, bearing, and the camera field-of-view as a single cohesive benchmark. We demonstrate the importance of this metric in AR applications in an example shown in Figure 7. 3 virtual cubes are overlaid at a fixed distance from a set of (real) physical orange cones. The cones are located at distances of 1, 5, and 10 m, respectively, away from the camera. The green cube has no error, the yellow cube is offset by 0.5 m and the red cube is offset by 1 m. Notice that, due to perspective, the cubes that are further from the camera appear closer to the cone, even though their relative error in meters is the same. This simple example highlights why geometric error alone does not do justice to AR positioning performance. Instead, display-proportional error computes the AR error as the distance between an object's true location and its estimated location when projected onto a 2D display, as a proportion of the display's horizontal size. In the example in Figure 7, the closest yellow box has a DPE of 0.23This error corresponds to approximately 1/4 of the screen width, while the farthest yellow box has a DPE of only .03, or about 1/33 of the screen width. In this sense, DPE captures the reprojected error of the estimated 3D locations, and can easily be used to calculate pixel error by simply multiplying by the display's horizontal resolution. Therefore, we formalize our error metric definitions as:




Figure 7: Virtual objects overlaid with identical geometric errors yield dramatically different display-proportional error (DPE).

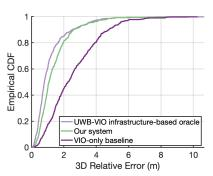


Figure 8: 3D Relative Location Error

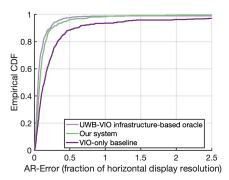


Figure 9: AR-specific Display Proportional Error

3D geometric error: We calculate the average pair-wise Euclidean distance in 3D between all pairs of mobile nodes in meters.

Display-Proportional Error: Let ϵ_{xy} be the xy component of the 3D geometric error, ϵ_z as the z component, dist as the true distance between the display and the target object, f_x as the camera's focal length (in pixels), and H_x as its horizontal resolution (in pixels):

$$\frac{\epsilon_{xy}}{|dist + \epsilon_z|} * \frac{f_x}{H_x},\tag{9}$$

6.3 Baselines

We compare the performance of Cappella with two baselines:³

(1) VIO-Only: a typical infrastructure-free localization method [10] that uses VIO for pose estimation relative to the start point. This is a common localization method in robotics, but it requires initialization and *a priori* knowledge of users' start points. Even though this assumption is not feasible for most multi-user AR applications, it allows us to more easily isolate the performance contributions from VIO and UWB ranging in our system.

(2) UWB-VIO infrastructure-based oracle: an infrastructure-based localization technique, which uses VIO to estimate 6DOF motion and UWB ranging to fixed beacons. We assume each fixed beacon (9 total) has a known global location in order to provide a baseline [61]. We consider this technique as our oracle and show that Cappella can achieve performance at nearly the same accuracy without relying on any of these pre-installed beacons.

6.4 Positioning Accuracy

We evaluate the positioning accuracy of Cappella across our evaluation dataset with 5 mobile users, on both single and multiple floors, and with a mixture of LOS and NLOS situations. Figure 8 shows the overall 3D relative localization error and compares it with our two baseline approaches. Cappella achieves a median 3D error of 0.9 m, compared to 2.5 m and 0.8 m in the VIO-Only baseline and UWB-VIO oracle, respectively. We can see that Cappella outperforms the VIO-Only baseline by leveraging the UWB ranging and collaborative pose estimation which mitigates drift over time. In addition,

Cappella achieves relatively similar accuracy to the UWB-VIO oracle, which relies on pre-installed infrastructure and *a priori* knowledge of beacons for trilateration that is unnecessary for Cappella.

As mentioned in Section 6.2, the 3D geometric error does not necessarily quantify the positioning performance relevant to AR applications. Figure 9 compares the AR performance of the three methods using DPE instead, which is a better representation of the pixel error the user will see in AR. In this context, a median DPE of 0.1 means that when the user is directly facing the physical target, the virtual target will be drawn only 10% of the display width away (128 pixels on a 1280x720 display, for example). By this metric, the virtual target will be at least *somewhere* on the screen whenever the DPE is less than 0.5.

6.5 Error vs. Separation Distance

Next, we evaluate Cappella's performance as a function of distance. The ground-truth relative distance between users varies from 0.2 m to 27 m, including many instances of complete NLOS. Figure 10-a demonstrates the 3D relative error of each sample test (any pair of users at every 5 s interval) grouped by the ground-truth pair-wise distances. As we can see, error in positioning tends to increase slightly with distance, either due to UWB nodes going out of range or inherent VIO drift. However, unlike geometric error, DPE actually improves with distance. This suggests that a visual display showing an overlay with faraway users' locations would still be effective at portraying those users' locations.

6.6 Drift Over Time

In many positioning systems, including VIO tracking, error increases with time. Dead reckoning systems have inherent drift that is inevitable, and small errors in local motion estimation will eventually accumulate. As seen in Figure 12, Cappella is able to greatly mitigate drift and keep an almost constant error distribution over time using UWB measurements between devices, while the VIO-Only baseline exhibits a steady linear drift despite loop closure.

6.7 Impact of Collaborative Positioning

To evaluate the impact of our collaborative particle filter formulation, we compare the 3D relative error of the naive independent PF and collaborative RBPF, explained in Section 4. To isolate the impact of other parameters, including user mobility, number of users,

³It should be noted that both of these baselines are originally proposed for absolute localization, so we obtain the relative localization for comparison with our system using Equation 3.

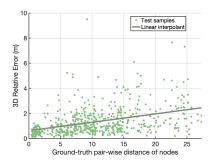


Figure 10: 3D geometric error increases linearly over larger pair-wise distances

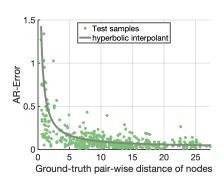


Figure 11: AR-specific error decreases over extended ranges due to lower sensitivity of AR displays

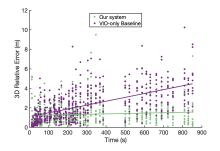


Figure 12: VIO drift over time leads to increasing errors, but Cappella preserves a uniform accuracy by leveraging UWB ranging

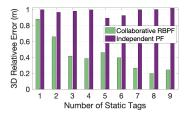




Figure 13: Cappella leverages a collaborative approach, which helps improve the accuracy as the number of nodes increases.





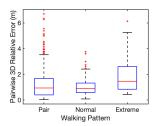


Figure 14: Cappella preserves high accuracy in different lighting, mobility, or NLOS conditions as well as walking patterns.

etc, we perform controlled experiments with a single user and 9 static tags deployed for baseline comparisons. Then we estimate the relative location of static tags with respect to the user for different subsets of tags changing from 1 to 9 randomly selected tags. As seen in Figure 13, collaborative RBPF has a clear advantage over Independent PF. While with 1 static node, they are very similar in 3D relative error of around 0.9 m, the error of collaborative RBPF decreases from 0.85 m to 0.22 m with the addition of static tags.

This was expected as collaborative RBPF takes advantage of other system nodes' estimates. Therefore, the drift of the mobile node is able to be somewhat mitigated by the averaging of noise across measurements to multiple other nodes. As more nodes are able to perform these "averaging corrections" together, the positioning system is able to converge to a more precise estimate than it could with nodes localizing individually. As a side conclusion, we can leverage this feature to further improve the positioning performance by deploying some static UWB tags with unknown locations. For example, in a first response operation, the users can deploy some static nodes at random locations as they move around the building to enhance their relative localization performance. Even though Cappella can operate completely infrastructure-free, it can nicely integrate with the infrastructure if one is present.

7 SENSITIVITY ANALYSIS

In this section, we elaborate on the computational overhead of Cappella's collaborative localization algorithms. We also describe additional tests we performed in other campus environments and evaluate the sensitivity of Cappella to varying user mobility patterns and NLOS conditions in these environments.

7.1 Computational Overhead

Real-time computational cost is one of the critical factors of an AR positioning system, especially in mobile applications. Compared to independent particle filtering, our collaborative formulation achieves higher accuracy at the cost of higher computational overhead. Table 1, however, shows that Cappella can still operate in real time on a reasonable CPU. It should be noted that our implementation is not heavily optimized, and our compute time includes significant system overhead. The key takeaway is that the run-time overhead increases almost linearly with the number of users.

Number of users	2	3	4	5
CPU Usage	2.3%	8.0%	16%	25%
Memory Usage (MB)	4	8	12	16

Table 1: Single threaded runtime performance on 2.4GHz i7 CPU

7.2 Performance Across Diverse Environments

In addition to the multi-story building tests described in Section 6, we also performed a series of tests across several other environments under different conditions, many of which are shown in Figure 6. These environments include: (1) a "busy" office (with furniture being moved and lights being turned on and off to simulate ordinary office commotion), (2) a campus cafe with a large atrium and spiral staircase, (3) a hallway intersection near some elevators inside a brick building, (4) a dimly lit parking garage with height variation and lots of concrete and metal blocking line of sight, (5) and an outdoor area between campus buildings. The results of these experiments are shown in Figure 14. We see that performance is consistent across all of these environments, with the parking garage performance suffering slightly due to the heavy NLOS conditions and low light. Note that the performance in all of these environments is slightly better than the primary multi-story building test, which was the most challenging due to its immense scale.

7.3 Impact of Mobility Pattern

Another factor affecting the performance of Cappella's positioning accuracy is the high dynamics of the environment and the mobility of users. To this end, we compared the system performance in 3 different walking scenarios: (1) when users were walking in pairs, which represents the near-best performance as the algorithm can take advantage of clean ranging estimates between each pair of users walking near each other, (2) normal walking when users randomly move in the space with a comfortable walking speed, and (3) when all of the users were performing fast movements, such as running, jumping, crawling, etc., for the purpose of stress testing the system. Figure 14 confirms the expected trend for different walking scenarios, and demonstrates that Cappella is resilient to fast motions and is therefore suitable for applications such as rescue operations or gaming.

7.4 NLOS Performance

Next, we study Cappella's positioning performance in NLOS scenarios. Previous analysis shows that UWB ranging degrades in complete NLOS [52] due to noisy time-of-flight estimates that mainly capture multipath reflections instead of the direct distance between nodes. To evaluate this effect, we performed 3 different controlled experiments with different levels of NLOS. The first experiment includes 5 users that walk mostly in LOS of each other, all on the same floor. We then repeated this experiment with users walking in a larger space, including both LOS and NLOS conditions. Finally, we performed the experiment while users were spread out across 3 floors with some heavy NLOS conditions, such as multiple concrete walls between users, or being apart by more than 1 floor. As we can see in Figure 14, the 3D relative localization drops slightly with the increase of NLOS conditions, but we can still maintain a median accuracy of 1 m even in NLOS and extended ranges over 10-20 m.

8 DISCUSSION

In this section, we discuss the mechanisms to relax assumptions made in our current implementation of Cappella and the potential future extensions.

Scalability: While our current evaluations reached a maximum of 5 mobile users, Cappella's collaborative approach should continue to improve in terms of localization accuracy (as shown in Figure 13) with even more users. This is mainly due to drift mitigation by averaging the noises across measurements to multiple nodes. However, eventually one would reach a computation and/or communication bottleneck. While our current implementation is not specifically optimized for scenarios with a large number of neighbors (many dozens), it would be possible to apply clustering heuristics based on user proximity. With a high density of users, it should be fairly easy to make sure that all clusters were at least partially connected. For applications where every user needs to know the location of every other user, each cluster would need to exchange their full state information with other clusters. We leave designing a highly scalable version of Cappella to future work.

User Interactions: In practice, Cappella works best when users occasionally pass near each other, resulting in high-confidence ranges and particle filter updates. So, the algorithm cannot benefit from collaboration if users are at the limits of the UWB range (100m in LOS and about 30m in severe NLOS). To avoid the performance degradation, one can add (arbitrarily placed) nodes. Such "breadcrumb dropping" techniques [33] have been widely proposed for rescue operations and are also compatible with Cappella.

Darkness: A limitation that is common among vision-based localization methods is sensitivity to low visibility conditions, such as smoke-filled rooms or extreme darkness. These conditions are commonplace for many search-and-rescue operations, such as fire-fighting. Our current experiments show that Cappella is resilient to partial darkness and dynamic conditions by leveraging the UWB ranging between users, but would still fail in total darkness.

Developing AR systems (even single-user) for these extreme conditions is challenging and an ongoing parallel research effort. Promising early results in 6DOF odometry systems that use infrared or millimeter wave sensing [19], which are inherently resilient to smoke, fog, and darkness, give us hope that an AR solution for emergency responders is on the horizon. When such an odometry source becomes available, we plan to integrate Cappella's infrastructure-free relative localization framework to provide a robust multi-user AR solution.

Gravity Estimates: Cappella relies on VIO to provide orientation estimates that directly align with the gravity direction and provides no mechanism for automatically calibrating misaligned accelerometers. While small errors in VIO's internal gravity estimation can be accounted for in the Gaussian noise model applied to VIO updates described in Section 4.2.2, there are certain situations where large errors may accumulate. For example, if users are riding in cars, trains, or elevators, the smooth acceleration may be misinterpreted as a change in gravity direction, which could cause integration errors in VIO. We have yet to characterize these errors, but they may become relevant in applications that involve navigation for transportation systems or in military use cases.

9 CONCLUSION

This paper proposes Cappella, a collaborative AR positioning system that allows multiple users to estimate their relative 6DOF poses in real-time. This system is free of infrastructure, is robust to environment dynamics and NLOS conditions, and maintains relatively low computational complexity to reduce power and update time. Cappella uses a form of Rao-Blackwellized particle filter to perform state estimation of the nodes jointly by using UWB ranging and VIO tracking. Cappella then displays the tracked nodes in an AR display in the coordinate frame of the user. Using the AR application, users can see where others are in the building despite walls, floors, and other obstacles creating NLOS conditions. We also present an AR metric that captures the quality of positioning with respect to the user's display specifications, and is well suited for augmented reality applications.

As future work, we are interested in using the Cappella approach to bootstrap and correct mapped locations within fixed infrastructure systems. There is the potential to create a hybrid infrastructure-based and infrastructure-free AR positioning environment that could provide the best of both worlds where rapidly deployed relative content could persist in the environment once fixed infrastructure is encountered.

ACKNOWLEDGEMENT

This work was supported in part by the CONIX Research Center, one of six centers in JUMP, a Semiconductor Research Corporation (SRC) program sponsored by DARPA as well as the NIST PSRC program and NSF.

REFERENCES

- Omar Ait Aider, Philippe Hoppenot, and Etienne Colle. 2005. A model-based method for indoor mobile robot localization using monocular vision and straightline correspondences. Robotics and Autonomous Systems 52, 2-3 (2005), 229–246.
- [2] Apple. 2018. SwiftShot: creating a game for augmented reality. https://developer.apple.com/documentation/arkit/swiftshot_creating_a_ game_for_augmented_reality Online. Accessed: 2018-10-20.
- [3] Apple. 2021. U1 Chipset. https://support.apple.com/en-us/HT212274 Online. Accessed: 2021-5-10.
- [4] Hyojoon Bae, Mani Golparvar-Fard, and Jules White. 2014. Rapid image-based localization using clustered 3d point cloud models with geo-location data for aec/fm mobile augmented reality applications. In Computing in Civil and Building Engineering (2014). 841–849.
- [5] Hyojoon Bae, Michael Walker, Jules White, Yao Pan, Yu Sun, and Mani Golparvar-Fard. 2016. Fast and scalable structure-from-motion based localization for high-precision mobile augmented reality systems. mUX: The Journal of Mobile User Experience 5, 1 (2016), 4.
- [6] Nan Bai, Yuan Tian, Ye Liu, Zhengxi Yuan, Zhuoling Xiao, and Jun Zhou. 2020. A high-precision and low-cost IMU-based indoor pedestrian positioning technique. IEEE Sensors Journal 20, 12 (2020), 6716–6726.
- [7] Prabib Barooah and Joao P Hespanha. 2007. Estimation on graphs from relative measurements. IEEE Control Systems Magazine 27, 4 (2007), 57–74.
- [8] M. Bauer, B. Bruegge, G. Klinker, A. MacWilliams, T. Reicher, S. Riss, C. Sandor, and M. Wagner. 2001. Design of a component-based augmented reality framework. In Proceedings IEEE and ACM International Symposium on Augmented Reality. 45–54. https://doi.org/10.1109/ISAR.2001.970514
- [9] Fabio Bellavia, Marco Fanfani, Fabio Pazzaglia, and Carlo Colombo. 2013. Robust selective stereo SLAM without loop closure and bundle adjustment. In International Conference on Image Analysis and Processing. Springer, 462–471.
- [10] Michael Bloesch, Sammy Omari, Marco Hutter, and Roland Siegwart. 2015. Robust visual inertial odometry using a direct EKF-based approach. In 2015 IEEE/RSJ international conference on intelligent robots and systems (IROS). IEEE, 298–304.
- [11] Christoph Brand, Martin J Schuster, Heiko Hirschmüller, and Michael Suppa. 2014. Stereo-vision based obstacle mapping for indoor/outdoor SLAM. In 2014 IEEE/RSJ International Conference on Intelligent Robots and Systems. IEEE, 1846–1853.
- [12] Zhiqiang Cao, Ran Liu, Chau Yuen, Achala Athukorala, Benny Kai Kiat Ng, Muraleetharan Mathanraj, and U-Xuan Tan. 2021. Relative Localization of Mobile

- Robots with Multiple Ultra-WideBand Ranging Measurements. In 2021 IEEE/RSJ International Conference on Intelligent Robots and Systems (IROS). IEEE, 5857–5863.
- [13] Srdjan Čapkun, Maher Hamdi, and Jean-Pierre Hubaux. 2002. GPS-free positioning in mobile ad hoc networks. Cluster Computing 5, 2 (2002), 157–167.
- [14] Luca Carlone, Miguel Kaouk Ng, Jingjing Du, Basilio Bona, and Marina Indri. 2011. Simultaneous localization and mapping using rao-blackwellized particle filters in multi robot systems. *Journal of Intelligent & Robotic Systems* 63, 2 (2011), 283–307.
- [15] Kenneth C Cheung, Stephen S Intille, and Kent Larson. 2006. An inexpensive bluetooth-based indoor positioning hack. In *Proceedings of UbiComp*, Vol. 6.
- [16] Mario Coppola, Kimberly N McGuire, Kirk YW Scheper, and Guido CHE de Croon. 2018. On-board communication-based relative localization for collision avoidance in Micro Air Vehicle teams. Autonomous robots 42, 8 (2018), 1787–1805.
- [17] DecaWave Corporation. 2015. The implementation of two-way ranging with the DW1000.
- [18] Ashutosh Dhekne, Ayon Chakraborty, Karthikeyan Sundaresan, and Sampath Rangarajan. 2019. TrackIO: tracking first responders inside-out. In 16th {USENIX} Symposium on Networked Systems Design and Implementation ({NSDI} 19). 751–764.
- [19] Christopher Doer and Gert F. Trommer. 2020. An EKF Based Approach to Radar Inertial Odometry. In 2020 IEEE International Conference on Multisensor Fusion and Integration for Intelligent Systems (MFI). 152–159. https://doi.org/10.1109/MFI49285.2020.9235254
- [20] Jakob Engel, Thomas Schöps, and Daniel Cremers. 2014. LSD-SLAM: Large-scale direct monocular SLAM. In European conference on computer vision. Springer, 834–849
- [21] Tolga Eren, OK Goldenberg, Walter Whiteley, Yang Richard Yang, A Stephen Morse, Brian DO Anderson, and Peter N Belhumeur. 2004. Rigidity, computation, and randomization in network localization. In *IEEE INFOCOM 2004*, Vol. 4. IEEE, 2673–2684.
- [22] Ulric Ferner, Henk Wymeersch, and Moe Z Win. 2008. Cooperative anchor-less localization for large dynamic networks. In 2008 IEEE International Conference on Ultra-Wideband. Vol. 2. IEEE. 181–185.
- [23] Christian Gentner and Markus Ulmschneider. 2017. Simultaneous localization and mapping for pedestrians using low-cost ultra-wideband system and gyroscope. In 2017 International Conference on Indoor Positioning and Indoor Navigation (IPIN). IEEE. 1–8.
- [24] David Gómez, Paula Tarrío, Juan Li, Ana M Bernardos, and José R Casar. 2013. Indoor augmented reality based on ultrasound localization systems. In International Conference on Practical Applications of Agents and Multi-Agent Systems. Springer, 202–212.
- [25] Giorgio Grisetti, Cyrill Stachniss, and Wolfram Burgard. 2007. Improved techniques for grid mapping with rao-blackwellized particle filters. IEEE transactions on Robotics 23, 1 (2007), 34–46.
- [26] Kexin Guo, Xiuxian Li, and Lihua Xie. 2019. Ultra-wideband and odometry-based cooperative relative localization with application to multi-UAV formation control. IEEE transactions on cybernetics 50, 6 (2019), 2590–2603.
- [27] Kexin Guo, Zhirong Qiu, Wei Meng, Lihua Xie, and Rodney Teo. 2017. Ultra-wideband based cooperative relative localization algorithm and experiments for multiple unmanned aerial vehicles in GPS denied environments. *International Journal of Micro Air Vehicles* 9, 3 (2017), 169–186.
- [28] Hadi Jamali-Rad, Hamid Ramezani, and Geert Leus. 2012. Cooperative localization in partially connected mobile wireless sensor networks using geometric link reconstruction. In 2012 IEEE International Conference on Acoustics, Speech and Signal Processing (ICASSP). IEEE, 2633–2636.
- [29] Jan Kallwies, Bianca Forkel, and Hans-Joachim Wuensche. 2020. Determining and Improving the Localization Accuracy of AprilTag Detection. In 2020 IEEE International Conference on Robotics and Automation (ICRA). IEEE, 8288–8294.
- [30] Manfred Klopschitz and Dieter Schmalstieg. 2007. Automatic reconstruction of wide-area fiducial marker models. In 2007 6th IEEE and ACM International Symposium on Mixed and Augmented Reality. IEEE, 71–74.
- [31] Patrick Lazik, Niranjini Rajagopal, Oliver Shih, Bruno Sinopoli, and Anthony Rowe. 2015. ALPS: A bluetooth and ultrasound platform for mapping and localization. In Proceedings of the 13th ACM conference on embedded networked sensor systems. 73–84.
- [32] Taehee Lee and Tobias Hollerer. 2008. Hybrid feature tracking and user interaction for markerless augmented reality. In 2008 IEEE Virtual Reality Conference. IEEE, 115, 1152
- [33] Jinyang Li, Zhiheng Xie, Xiaoshan Sun, Jian Tang, Hengchang Liu, and John A Stankovic. 2018. An automatic and accurate localization system for firefighters. In 2018 IEEE/ACM Third International Conference on Internet-of-Things Design and Implementation (IoTDI). IEEE, 13–24.
- [34] Ming Li, Zhuang Chang, Zhen Zhong, and Yan Gao. 2020. Relative localization in multi-robot systems based on dead reckoning and uwb ranging. In 2020 IEEE 23rd International Conference on Information Fusion (FUSION). IEEE, 1–7.
- [35] Ran Liu, Chau Yuen, Tri-Nhut Do, Dewei Jiao, Xiang Liu, and U-Xuan Tan. 2017. Cooperative relative positioning of mobile users by fusing IMU inertial and UWB ranging information. In 2017 IEEE International Conference on Robotics and Automation (ICRA). IEEE, 5623–5629.

- [36] Guoyu Lu and Chandra Kambhamettu. 2014. Image-based indoor localization system based on 3d sfm model. In *Intelligent Robots and Computer Vision XXXI:* Algorithms and Techniques, Vol. 9025. International Society for Optics and Photonics, 90250H.
- [37] Blair MacIntyre and Steven Feiner. [n.d.]. A Distributed 3D Graphics Library.
- [38] David Moore, John Leonard, Daniela Rus, and Seth Teller. 2004. Robust distributed network localization with noisy range measurements. In Proceedings of the 2nd international conference on Embedded networked sensor systems. 50–61.
- [39] Alessandro Mulloni, Hartmut Seichter, and Dieter Schmalstieg. 2011. Handheld augmented reality indoor navigation with activity-based instructions. In Proceedings of the 13th international conference on human computer interaction with mobile devices and services. 211–220.
- [40] Raul Mur-Artal, Jose Maria Martinez Montiel, and Juan D Tardos. 2015. ORB-SLAM: a versatile and accurate monocular SLAM system. *IEEE transactions on robotics* 31, 5 (2015), 1147–1163.
- [41] Radhika Nagpal, Howard Shrobe, and Jonathan Bachrach. 2003. Organizing a global coordinate system from local information on an ad hoc sensor network. In *Information processing in sensor networks*. Springer, 333–348.
- [42] Christian Namislo. 1984. Analysis of mobile radio slotted ALOHA networks. IEEE Journal on Selected Areas in Communications 2, 4 (1984), 583–588.
- [43] Ty Nguyen, Kartik Mohta, Camillo J Taylor, and Vijay Kumar. 2020. Vision-based multi-MAV localization with anonymous relative measurements using coupled probabilistic data association filter. In 2020 IEEE International Conference on Robotics and Automation (ICRA). IEEE, 3349–3355.
- [44] Thien Hoang Nguyen, Thien-Minh Nguyen, and Lihua Xie. 2021. Range-focused fusion of camera-IMU-UWB for accurate and drift-reduced localization. *IEEE Robotics and Automation Letters* 6, 2 (2021), 1678–1685.
- [45] John-Olof Nilsson and Peter Händel. 2013. Recursive Bayesian initialization of localization based on ranging and dead reckoning. In 2013 IEEE/RSJ International Conference on Intelligent Robots and Systems. IEEE, 1399–1404.
- [46] Jan Ohlenburg, Iris Herbst, Irma Lindt, Thorsten Fröhlich, and Wolfgang Broll. 2004. The MORGAN Framework: Enabling Dynamic Multi-User AR and VR Projects. In Proceedings of the ACM Symposium on Virtual Reality Software and Technology (Hong Kong) (VRST '04). Association for Computing Machinery, New York, NY, USA, 166–169. https://doi.org/10.1145/1077534.1077568
- [47] Fredrik Olsson, Jouni Rantakokko, and Jonas Nygårds. 2014. Cooperative localization using a foot-mounted inertial navigation system and ultrawideband ranging. In 2014 International Conference on Indoor Positioning and Indoor Navigation (IPIN). IEEE, 122–131.
- [48] Dan C Popescu, Mark Hedley, and Thuraiappah Sathyan. 2012. Tracking in dynamic anchorless wireless networks based on Manifold Flattening. In Proceedings of the 2012 IEEE/ION Position, Location and Navigation Symposium. IEEE, 321–327.
- $\label{eq:continuous} \mbox{[49] FY20 Army Programs. [n.d.]. Integrated Visual Augmentation System (IVAS).}$
- [50] Tong Qin, Peiliang Li, and Shaojie Shen. 2018. Vins-mono: A robust and versatile monocular visual-inertial state estimator. *IEEE Transactions on Robotics* 34, 4 (2018), 1004–1020.
- [51] Hadi Jamali Rad, Alon Amar, and Geert Leus. 2011. Cooperative mobile network localization via subspace tracking. In 2011 IEEE International Conference on Acoustics, Speech and Signal Processing (ICASSP). IEEE, 2612–2615.
- [52] Niranjini Rajagopal, John Miller, Krishna Kumar Reghu Kumar, Anh Luong, and Anthony Rowe. 2019. Improving augmented reality relocalization using beacons and magnetic field maps. In 2019 International Conference on Indoor Positioning and Indoor Navigation (IPIN). IEEE, 1–8.
- [53] Xukan Ran, Carter Slocum, Maria Gorlatova, and Jiasi Chen. 2019. ShareAR: Communication-efficient multi-user mobile augmented reality. In Proceedings of the 18th ACM Workshop on Hot Topics in Networks. 109–116.
- [54] Holger T. Regenbrecht and Michael T. Wagner. 2002. Interaction in a Collaborative Augmented Reality Environment. In CHI '02 Extended Abstracts on Human Factors in Computing Systems (Minneapolis, Minnesota, USA) (CHI EA '02). Association for Computing Machinery, New York, NY, USA, 504–505. https://doi.org/10.1145/506443.506451
- [55] Andreas Savvides, Chih-Chieh Han, and Mani B Strivastava. 2001. Dynamic fine-grained localization in ad-hoc networks of sensors. In Proceedings of the 7th annual international conference on Mobile computing and networking. 166–179.
- [56] Chong Shao, Bashima Islam, and Shahriar Nirjon. 2018. Marble: Mobile augmented reality using a distributed ble beacon infrastructure. In 2018 IEEE/ACM Third International Conference on Internet-of-Things Design and Implementation (IoTDI). IEEE, 60-71.
- [57] Wang Shule, Carmen Martínez Almansa, Jorge Peña Queralta, Zhuo Zou, and Tomi Westerlund. 2020. Uwb-based localization for multi-uav systems and collaborative heterogeneous multi-robot systems. *Procedia Computer Science* 175 (2020), 357–364.
- [58] Yang Song, Mingyang Guan, Wee Peng Tay, Choi Look Law, and Changyun Wen. 2019. UWB/LiDAR Fusion for cooperative range-only SLAM. In 2019 International Conference on Robotics and Automation (ICRA). IEEE, 6568–6574.
- $[59] \ \ Sebastian\ Thrun.\ 2002.\ Probabilistic\ robotics.\ \textit{Commun. ACM}\ 45, 3\ (2002), 52-57.$
- [60] Viktor Walter, Nicolas Staub, Antonio Franchi, and Martin Saska. 2019. Uvdar system for visual relative localization with application to leader-follower formations

- of multirotor uavs. IEEE Robotics and Automation Letters 4, 3 (2019), 2637-2644.
- [61] Chen Wang, Handuo Zhang, Thien-Minh Nguyen, and Lihua Xie. 2017. Ultra-wideband aided fast localization and mapping system. In 2017 IEEE/RSJ International Conference on Intelligent Robots and Systems (IROS). IEEE, 1602–1609.
- [62] John Wang and Edwin Olson. 2016. AprilTag 2: Efficient and robust fiducial detection. In 2016 IEEE/RSJ International Conference on Intelligent Robots and Systems (IROS). IEEE, 4193–4198.
- [63] Hao Xu, Luqi Wang, Yichen Zhang, Kejie Qiu, and Shaojie Shen. 2020. Decentralized visual-inertial-uwb fusion for relative state estimation of aerial swarm. In 2020 IEEE international conference on robotics and automation (ICRA). IEEE, 8776–8782.
- [64] Hao Xu, Yichen Zhang, Boyu Zhou, Luqi Wang, Xinjie Yao, Guotao Meng, and Shaojie Shen. 2021. Omni-swarm: A Decentralized Omnidirectional Visual-Inertial-UWB State Estimation System for Aerial Swarm. arXiv preprint arXiv:2103.04131 (2021).
- [65] Suya You, Ulrich Neumann, and Ronald Azuma. 1999. Hybrid inertial and vision tracking for augmented reality registration. In Proceedings IEEE Virtual Reality (Cat. No. 99CB36316). IEEE, 260–267.
- [66] Wang Yuan, Zhijun Li, and Chun-Yi Su. 2016. RGB-D sensor-based visual SLAM for localization and navigation of indoor mobile robot. In 2016 International Conference on Advanced Robotics and Mechatronics (ICARM). IEEE, 82–87.
- [67] Boxin Zhao, Zongzhe Li, Jun Jiang, and Xiaolin Zhao. 2020. Relative Localization for UAVs Based on April-Tags. In 2020 Chinese Control And Decision Conference (CCDC). IEEE, 444–449.
- [68] Thomas Ziegler, Marco Karrer, Patrik Schmuck, and Margarita Chli. 2021. Distributed formation estimation via pairwise distance measurements. IEEE Robotics and Automation Letters 6, 2 (2021), 3017–3024.